

www.hermonmaine.gov

Incorporated June 14th, 1814



## **INDEX**

<u>Pg. 2:</u>	<b>Boston Post Cane</b>	<u>Pg. 21-25:</u>	Motor Vehicle
Pg. 3-4:	Burn Permits	Pg. 26:	Police Phone Numbers &
			Helpful Links
Pg. 5:	Childcare Facilities	Pg. 27:	Real Estate Taxes
<u>Pg. 6:</u>	Concealed Carry in Maine	<u>Pg. 28:</u>	Hermon Recreation Department
<u>Pg. 7-8 :</u>	Consumer Fireworks Ordinance	Pg. 29-30:	School Department
<u>Pg. 9:</u>	Contact Numbers	Pg. 31-33:	Staff Directory
Pg. 10-11	: Curbside Pickup	Pg. 34-36:	Transfer Station Schedule
Pg. 12-13	: Dogs	Pg. 37-38:	Vital Records
Pg. 14:	<b>Driveway Sand &amp; Winter Tips</b>	Pg. 39:	Voter Registrations
Pg. 15-16 Waste Di	: Electronic & Hazardous sposal	Pg. 40-41:	Zero Sort Recycling
Pg 17-18:	General Assistance	<u>Pg. 42:</u>	Zero Sort Recycling Chart
Pg. 19: Informat	Hermon Connection ion	Pg. 43-44:	Hermon Road Index
Pg. 20:	Inland Fisheries & Wildlife		

The following forms can be acquired online at www.hermonmaine.gov.

**•Building Permits** 

•Plumbing Permits

•Citizen Involvement Form

•Homestead Application

•Veteran Property Tax Exemption

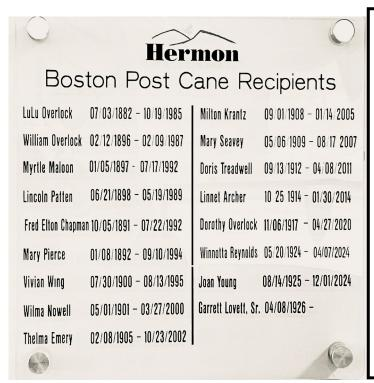
•Veteran Widow Tax Exemption

• House Numbering Forms



#### **BOSTON POST CANE**

The Town of Hermon has long participated in the tradition of the Boston Post Cane. This tradition was established in 1909 by Edwin Grozier, Editor and Publisher of the Boston Post Newspaper. On August 2, 1909 Mr. Grozier sent letters to 700 Boards of Selectman in Maine, Massachusetts, New Hampshire and Rhode Island asking them to be trustees of the 700 ebony, gold topped canes that he had commissioned to be made during the previous year. 431 New England towns responded to Mr. Grozier's letter and received their special cane to be presented as an honor to each town's oldest resident. The recipient held the honor as long as they lived. Upon death, the cane would be awarded to the next oldest resident. A stipulation in the letter was that the Cane would belong to the town and not the resident who received it.



Hermon proudly displays what is believed to be the towns original Boston Post Cane. It is generally believed the Boston Post Cane tradition of honoring each town's oldest resident began in 1909 when the Boston Post gave gold-headed, ebony canes to 700 New England towns for that purpose. The intent was for town to loan the cane to the designated recipient. Over the years, many towns lost canes and many no longer honor the tradition. In 1930, after much controversy, eligibility was opened to women.

Hermon continues the tradition of honoring its oldest citizen by awarding a complimentary cane, while the original cane remains on display for all to enjoy.

Do you know an individual who may qualify for the honor of holding the cane? Please contact the Hermon Town Clerk at (207) 848-1010.



#### **BURN PERMITS**

Burn permits are issued on class-1 and class-2 days through the state's online portal.

#### Visit the site below to check the fire danger report:

http://www.maine.gov/dacf/mfs/wildfire\_danger\_report/index.html

#### Where can I obtain a burn permit?

• Online 24 hours a day through the Maine Forest Service for no fee. (Site listed below).

#### Visit the site below for an online burn permit:

https://www13.informe.org/burnpermit/public/index.html

A burn permit is required by state law. The materials permitted for burning are restricted. Before burning or requesting a site inspection make sure your pile doesn't contain the following materials:

Pressure treated or painted wood	Plastics	Styrofoam	Insulation	Vinyl Siding
Rubber	Metals	Food Waste	Chemicals	Trash
Asphalt Shingles	Cardboard	Mattresses	Furniture	Tires
Tar	Paints	Furniture	Solvents	Sludge

**Standing Open Burning Rules** 

- Permits may be issued only on the day of the burn.
- Permits may be issued on class 1 & 2 days. Class day can be determined by going to the Maine Forest Service website <u>at www.maine.gov/doc/mfs</u> and clicking on the FIRE DANGER link. This can be done after 9a.m, when the site is updated.
- Burning will be conducted only after 5p.m. Burning before 5p.m. will require a site inspection from a Hermon Fire Department member. If there is snow cover, or if it's raining, a site inspection may not be required.
- If burning on rented property, written consent must be obtained from the landowner.
- A minimum of two people is required to be on site.
- Hand tools and a water supply (garden hose, buckets of water, etc.) are required.
- The Fire Chief, his designee, or any fire officer may make exceptions to any of the above requirements. Exceptions require a site inspection with the person requesting the permit. As an example, a person requesting to burn brush in the backyard of a residential area may be held to the after 5 rule or class 2 day only. While someone burning brush in a gravel put with several hundred yards clearance to any exposure may have the conditions waved to suit the scenario.

Please call if you have any questions.

Hermon Fire Department (207) 848-5986

Penobscot County Dispatch (207) 945-4636











# **Childcare Facilities**

Denise's Daycare Denise Deschaine 603 Bog Road 478-5579 7:00am-5:00pm	Early Learning Center Childcare and Preschool Corey & Kelley Staples 17 Liberty Dr 852-3608
Hermon Childrens Learning Ctr Amanda Damien 71 Freedom Parkway 848-7716	The Fun House Daycare & Preschool Carrie A. Bridge 2776 Route 2 848-5169
Kids Under Construction Daycare Patricia Watson 155 Klatte Road 478-1620 7:00am-5:00pm  Kozy Kids April Crisafulli 523 Streamside Avenue 605-0306 7:00am-5:30pm	Tiny Sprouts Daycare Lindsay Arnold 2120 Route 2 974-6786  VIP Kids Daycare Heather Johnson 43 Crogan Road 848-2054
Little Hawks Nest Renee Richardson 2447 Route 2 605-0636  Little One Daycare Rose Aubrey 2459 Route 2 307-7122 & 631-1007 6:30am-8:30pm	

This list includes registered childcare, preschool, nursery school and registered babysitting services.

Revised: 05/08/2025



# **Concealed Carry in Maine**

Please visit Maine.gov for information on concealed carry in Maine.			
Concealed Handgun Booklet:			
https://www.maine.gov/dps/msp/sites/maine.gov	.dps.msp/files/inline-files/CFP%20Booklet.pdf		
In-State Concealed Handgun Permit Application	:		
https://www.maine.gov/dps/msp/sites/maine.gov	.dps.msp/files/inline-files/CHP_Res_Full23.pdf		
Contact Information:			
45 Commerce Dr., Augusta			
Mailing Address: 164 State House			

Station, Augusta, ME. 04333 Phone: (207) 624-7210 Fax (207) 287-3424



#### **CONSUMER FIREWORKS ORDINANCE**

#### Purpose:

The Hermon Town Council recognizes that, while the State of Maine has legalized the use of consumer fireworks, they still present a danger of injury and fire. To enhance the public safety and welfare of its citizens and community, the Council adopts this ordinance to prohibit use and sale of consumer fireworks in the Town of Hermon.

#### Definitions:

- 1. Consumer fireworks. "Consumer fireworks" has the same meaning as in 27 Code of Federal Regulations, Section 555.11 or subsequent provision, but includes only products that are tested and certified by a 3<sup>rd</sup>-party testing laboratory as conforming with United States Consumer Product Safety Commission standards, in accordance with 15 United States Code, Chapter 47. "Consumer fireworks" does not include the following products:
  - a. Missile-type rockets, as defined by the State Fire Marshal by rule;
  - b. Helicopters and aerial spinners, as defined by the State Fire Marshal by rule;
  - c. Sky rockets and bottle rockets. For purposes of this paragraph, "sky rockets and bottle rockets" means cylindrical tubes containing not more than 20 grams of chemical composition, as defined by the State Fire Marshal by rule, with a wooden stick attached for guidance and stability that rise into the air upon ignition and that may product a burst of color or sound at or near the height of flight.
- 2. Display. Display means an entertainment feature where the public or provide group is admitted or permitted to view the display or discharge of the fireworks of special effects.

#### Prohibition:

No person shall use, possess with the intent to use in the Town of Hermon, sell, possess with the intent to sell in the Town of Hermon, or offer for sale consumer fireworks.



#### Exception:

This section does not apply to a person issued a fireworks display permit by the State of Maine pursuant to 8 M.R.S.A. 227-A.

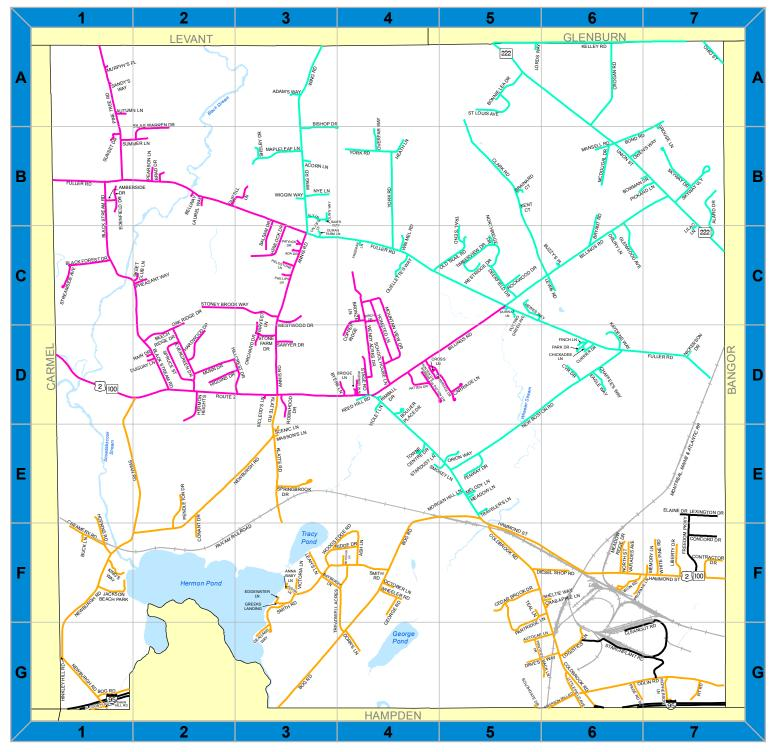
#### Seizure and Disposal of Fireworks:

The Town may seize consumer fireworks that the Town has probable cause to believe are used, possessed or sold in violation of this section and shall forfeit seized consumer fireworks to the State for disposal.



# **CONTACT NUMBERS CUTOUT**

CALL 911 in an emergency!		Emergency/Non-Emergency Services			
		Poison Control Center		1(800) 222- 1222	
Remember to give them	the following information:	Dirigo Search & Rescue	Dirigo Search & Rescue Emergency		9272
Name, Phone Number, L	ocation, Directions	Non-Emergency Dispate	h	945-4636	
Wrecker Services		State Police (Bangor)		973-	3700
Bouchard & Sons Towing	862-5050	Hermon Fire Departmen	t	848-	5986
Wildlife Services			Recycling		
Dead Birds: Inland Fishe	eries & Wildlife	287-5252	Clean Waste Oil Products:		
Maine Center for Diseas	e Control & Prevention	1(800) 821-5821	Vehicle Management Serv	ices, Inc	848-3776
Game Warden		941-4440	Taxi Services		
Trapping: Tim Witham		944-7134	Dicks Taxi, Inc		942-6403
Garbage Collection		Utilities			
Casella Waste Systems	1(800) 639-6205	Versant Power (Electrici	ty)	973-	2000
Town Office		Central Maine Power (E	lectricity)	1-800-7	50-4000
Phone	848-1010	Consolidated Communic	cations(Internet/Phone)	1(800)-2	240-5019
Website	hermonmaine.gov	DISH Network (Television) 848		848-	5734



Curbside trash collection service is provided by Pine Tree Waste Services. Place items for pickup at curbside by 7:00 AM on scheduled day. If you have any questions, call the Town Office at 848-1010 or PTW dispatch at 1-800-639-6205.

Pine Tree Waste celebrates the following holidays: New Years Day, Memorial Day, Fourth of July, Labor Day, Thanksgiving Day and Christmas. Hermon's trash collection days are Wednesday, Thursday and Friday. If your trash pickup day falls on one of these holidays or after, pickup will be delayed one day during that week.

#### **SOLID WASTE COLLECTION DAY**



Note: Pine Tree Waste does not enter private roads/driveways so you will need to take your household waste to the nearest public road.



TOWN OF HERMON
RESIDENTIAL CURBSIDE TRASH
COLLECTION SCHEDULE





Acorn Lone*	na	Evergroop Drive	l D3	Muna Driva	T D2	Ctonoubrook May	C2 C2
Acorn Lane* Ada Drive*	B3 C3	Evergreen Drive	D2	Munn Drive	D2 A1	Strongybrook Way	C2,C3
Adam's Way*	A3	Fairway Lane*	C5	Murphy's Place*	AI	Streamside Avenue Summer Lane	C1 B1,B2
Alard Drive	B7,C7	•	E5	New Boston Road	D6,D5,E5	Sunner Lane Sunset Drive*	B1,B2
Amberside Drive	B1,C7	Fenway Drive Fieldstone Lane*	C3	Newburgh Road	E3,E2,F2,F1,G1	Swan Road	D1,E1,E2,F2
Anna Baby Lane*	F3	Finch Lane*	D6	Nickerson Drive*	D7	Swall Noau	D1,L1,L2,12
Annis Road	C3,D3	Freedom Parkway	E7,F7	North County Road	G1	Teal Lane*	F5
Ash Lane	F4	Freeman Lane*	C4	North Street	F6	Timberview Drive	C5
Autocar Lane*	G5,G6	Fuller Road	B1,B2,B3,C3,C4,C5, C6,D6,D7	Northridge Drive	C5	Towne Centre Drive*	E4
Autumn Lane*	A1	Tulici Nodu	C6,D6,D7	Nye Lane	B3	Trail's End*	B5,C5
/ detailin Lane	711	Geagans Way*	G3	Trye Lane	23	Traveler's Lane*	E5
Balsam Drive	B3,C3	George Road	F4	Oak Ridge Drive	C2,D2	Treadwell Acres	F4,G4
Bayberry Lane	F3	Glenwood Avenue	B6,C6	October Lane*	F4	11000111110100	,
Beech Ridge Drive	D2	Greeks Landing*	F3	Odlin Road	G6,G7	Union Street	A5,A6,B6,B7,C7
Bellway*	B2	Grouse Lane*	B7	Ohio Street	A7		-, -, -, ,-
Billings Road	B7,B6,C6,C5,D5,D4	Guptill Lane*	B2,B3	Old Trail Road	C4,C5	Vafiades Avenue	F6
Birch Drive	C4		,	Olin's Way	B3	Victoria Lane*	F3
Bishop Drive	B3	Hammond Street	E5,F5,F6,F7	Orchard Drive	D3	Violet Lane	D4
Black Forest Drive	C1	Hardwood Drive	D2	Orion Way*	E5		
Blackstream Road	B1,C1, C2,D2	Harvest Lane	C3,D3	Ouellette's Way*	C4	Webber Drive	D4
Bog Road	E5,E4,F4,G4,G3,G1	Heath Lane*	B4	Overfar Way*	B4	Wendy Acres Drive	C4,D4
Bond Road	A7,B7,B6	Hemlock Drive	C3	Owen's Way*	B6	Werner Way	D4
Bonnie Lea Drive	A5	Hermon Heights	D2	5		Westridge Drive	C5
Boulier Place Drive	D4	Hewes Way*	C5	Page Road West*	G6	Westwood Drive	C3
Bowman Drive*	B7	Higgins Drive	D2	Park Drive*	D6	Wheeler Road	F4
Brad Drive*	B2	Hillcrest Drive	D3	Partridge Lane*	F6,F5,G5	White Pine Road*	F7
Brainard Court*	B5	Hinkley Hill Road	G1	Patrick Drive*	C3	Wiggin Way*	B3
Bridge Lane*	D4	Homsted Lane	C4,D4	Patten Drive	D4	Win Mel Road*	C4
Bronze Lane*	C4	Hopkins Road	E1,F1	Pearson Lane*	B2	Wing Road	A3,B3,C3
Brooker Lane*	F4	Hunter Drive*	D4	Pendleton Drive	E2,F2	Woods Edge Road	F3,F4
Bryant Road	B6,C6	Truncer Brive	D-7	Pheasant Way*	C2	Woods Eage Road	13,14
Buck Lane*	F1	Interstate 95	G1,G6,G7	Phillips Lane*	C3	York Road	B4,C4
Buzzy's Place*	C6	Iron Road*	F6	Pickard Lane*	B6,B7	TOTK NOUG	B4,C4
Byers Lane*	D4	II OII NOAU	10	Pine Tree Road	A1,B1		
byers Larie	D-T	Jackson Beach Park*	F1	Pit Road*	G7		
Caleb's Court*	B3	Justin Lane*	F3	Printer's Drive*	G5,G6		
Cambridge Drive	D4,D5	Justin Lanc	13	Propane Lane*	F6,F7		
Carriage Lane*	D5	Kayden's Way	D6	Putting Green Avenue*	C5		
Cedar Brook Drive	F5	Kelley Road	A5,A6,A7	Tutting Green Avenue	CS		
Chaffee's Way*	D6	Kent Court*	B5	Rain Drive*	D2		
Chickadee Lane*	D6	Kimball Drive*	D4	Reed Hill Road	D4		
Clark Road	A5,B5.C5,C6	King's Way*	F1	Ridge Drive	F3,F4		
Cleanout Road	G6,F7,G7	Klatte Road	D3,E3	Robinhood Drive	D3		
Coldbrook Road	F5,F6,G6	THE COURT	20,20	Rockwood Drive	C5		
Conant Drive*	E2,F2	Laurel Way*	B2	Route 2	D1,D2,D3,D4, E4,E5,F5,F6,F7		
Concord Drive	F7	Leah's Lane*	F3	House 2	E4,E5,F5,F6,F7		
Contractor Drive*	F7	Lewis Road	C6	Sam's Way	D2		
Copper Ridge					D.3		
CODDEL DIDE	C4.D4				B3 A1		
	C4,D4 F6	Lexington Drive	E7	Sandy's Way*	A1		
Crab Apple Lane*	F6	Lexington Drive Liberty Drive*	E7 F7	Sandy's Way* Sawyer Drive*	A1 D3		
Crab Apple Lane* Creamery Road	F6 F1	Lexington Drive Liberty Drive* Lilac Lane*	E7 F7 C7	Sandy's Way* Sawyer Drive* Scenic Lane*	A1 D3 E3		
Crab Apple Lane* Creamery Road Crogan Road	F6	Lexington Drive Liberty Drive* Lilac Lane* Lily Lane	E7 F7 C7 B3	Sandy's Way* Sawyer Drive* Scenic Lane* School House Lane	A1 D3 E3 D4		
Crab Apple Lane* Creamery Road Crogan Road Cross Lane*	F6 F1 A6 D4	Lexington Drive Liberty Drive* Lilac Lane* Lily Lane Littlefield Avenue	E7 F7 C7 B3 G6	Sandy's Way* Sawyer Drive* Scenic Lane* School House Lane Shaw Hill Road	A1 D3 E3 D4 G1		
Crab Apple Lane* Creamery Road Crogan Road Cross Lane* Currier Drive*	F6 F1 A6 D4 D6	Lexington Drive Liberty Drive* Lilac Lane* Lily Lane Littlefield Avenue Logistics Lane*	E7 F7 C7 B3 G6 G6	Sandy's Way* Sawyer Drive* Scenic Lane* School House Lane Shaw Hill Road Shelby Drive	A1 D3 E3 D4 G1 B3		
Crab Apple Lane* Creamery Road Crogan Road Cross Lane*	F6 F1 A6 D4	Lexington Drive Liberty Drive* Lilac Lane* Lily Lane Littlefield Avenue	E7 F7 C7 B3 G6	Sandy's Way* Sawyer Drive* Scenic Lane* School House Lane Shaw Hill Road Shelby Drive Sheltie Way	A1 D3 E3 D4 G1 B3 F6		
Crab Apple Lane* Creamery Road Crogan Road Cross Lane* Currier Drive* Cyr Drive*	F6 F1 A6 D4 D6 D6	Lexington Drive Liberty Drive* Lilac Lane* Lily Lane Littlefield Avenue Logistics Lane* Lords Way*	E7 F7 C7 B3 G6 G6 A5	Sandy's Way* Sawyer Drive* Scenic Lane* School House Lane Shaw Hill Road Shelby Drive Sheltie Way Silas Warren Drive	A1 D3 E3 D4 G1 B3 F6 B2		
Crab Apple Lane* Creamery Road Crogan Road Cross Lane* Currier Drive* Cyr Drive*  Dave's Way*	F6 F1 A6 D4 D6 D6 G5,G6	Lexington Drive Liberty Drive* Lilac Lane* Lily Lane Littlefield Avenue Logistics Lane* Lords Way*  Mack Lane*	E7 F7 C7 B3 G6 G6 A5	Sandy's Way* Sawyer Drive* Scenic Lane* School House Lane Shaw Hill Road Shelby Drive Sheltie Way Silas Warren Drive Skeet Club Lane*	A1 D3 E3 D4 G1 B3 F6 B2 C2		
Crab Apple Lane* Creamery Road Crogan Road Cross Lane* Currier Drive* Cyr Drive*  Dave's Way* Deerfield Drive	F6 F1 A6 D4 D6 D6 G5,G6 C5	Lexington Drive Liberty Drive* Lilac Lane* Lily Lane Littlefield Avenue Logistics Lane* Lords Way*  Mack Lane* Mansell Road	E7 F7 C7 B3 G6 G6 A5	Sandy's Way* Sawyer Drive* Scenic Lane* School House Lane Shaw Hill Road Shelby Drive Sheltie Way Silas Warren Drive Skeet Club Lane* Skyway Drive	A1 D3 E3 D4 G1 B3 F6 B2		
Crab Apple Lane* Creamery Road Crogan Road Cross Lane* Currier Drive* Cyr Drive*  Dave's Way* Deerfield Drive Diesel Shop Road	F6 F1 A6 D4 D6 D6 G5,G6 C5 F5,F6	Lexington Drive Liberty Drive* Lilac Lane* Lily Lane Littlefield Avenue Logistics Lane* Lords Way*  Mack Lane* Mansell Road Mapleleaf Lane	E7 F7 C7 B3 G6 G6 A5 G6 A5	Sandy's Way* Sawyer Drive* Scenic Lane* School House Lane Shaw Hill Road Shelby Drive Sheltie Way Silas Warren Drive Skeet Club Lane* Skyway Drive Skyway Valley	A1 D3 E3 D4 G1 B3 F6 B2 C2 B7 B7		
Crab Apple Lane* Creamery Road Crogan Road Cross Lane* Currier Drive* Cyr Drive*  Dave's Way* Deerfield Drive Diesel Shop Road Dorr's Lane*	F6 F1 A6 D4 D6 D6 C5 F5,F6 G4	Lexington Drive Liberty Drive* Lilac Lane* Lily Lane Littlefield Avenue Logistics Lane* Lords Way*  Mack Lane* Mansell Road Mapleleaf Lane Masson's Lane*	E7 F7 C7 B3 G6 G6 A5 G6 A5 G6 B6 B6 B3 E3	Sandy's Way* Sawyer Drive* Scenic Lane* School House Lane Shaw Hill Road Shelby Drive Sheltie Way Silas Warren Drive Skeet Club Lane* Skyway Drive Skyway Valley Smith Road	A1 D3 E3 D4 G1 B3 F6 B2 C2 B7 B7 F4,F3,G3		
Crab Apple Lane* Creamery Road Crogan Road Cross Lane* Currier Drive* Cyr Drive*  Dave's Way* Deerfield Drive Diesel Shop Road Dorr's Lane* Drury Lane*	F6 F1 A6 D4 D6 D6 C5 F5,F6 G4 C6	Lexington Drive Liberty Drive* Lilac Lane* Lily Lane Littlefield Avenue Logistics Lane* Lords Way*  Mack Lane* Mansell Road Mapleleaf Lane Masson's Lane* McDougal Drive	E7 F7 C7 B3 G6 G6 A5 G6 A5 B6 B8 B3 E3 B6	Sandy's Way* Sawyer Drive* Scenic Lane* School House Lane Shaw Hill Road Shelby Drive Sheltie Way Silas Warren Drive Skeet Club Lane* Skyway Drive Skyway Valley Smith Road Smokey Lane*	A1 D3 E3 D4 G1 B3 F6 B2 C2 B7 B7 F4,F3,G3 E4,E5		
Crab Apple Lane* Creamery Road Crogan Road Cross Lane* Currier Drive* Cyr Drive*  Dave's Way* Deerfield Drive Diesel Shop Road Dorr's Lane* Drury Lane* Duguay Lane*	F6 F1 A6 D4 D6 D6 C5 F5,F6 G4 C6 D2	Lexington Drive Liberty Drive* Lilac Lane* Lily Lane Littlefield Avenue Logistics Lane* Lords Way*  Mack Lane* Mansell Road Mapleleaf Lane Masson's Lane* McDougal Drive McLeod's Lane*	E7 F7 C7 B3 G6 G6 A5 G6 A5 B6 B8 B3 E3 B6 D3	Sandy's Way* Sawyer Drive* Scenic Lane* School House Lane Shaw Hill Road Shelby Drive Sheltie Way Silas Warren Drive Skeet Club Lane* Skyway Drive Skyway Valley Smith Road Smokey Lane* Southgate Drive*	A1 D3 E3 D4 G1 B3 F6 B2 C2 B7 B7 F4,F3,G3 E4,E5 G5		
Crab Apple Lane* Creamery Road Crogan Road Cross Lane* Currier Drive* Cyr Drive*  Dave's Way* Deerfield Drive Diesel Shop Road Dorr's Lane* Drury Lane*	F6 F1 A6 D4 D6 D6 C5 F5,F6 G4 C6	Lexington Drive Liberty Drive* Lilac Lane* Lily Lane Littlefield Avenue Logistics Lane* Lords Way*  Mack Lane* Mansell Road Mapleleaf Lane Masson's Lane* McDougal Drive McLeod's Lane* McPherson Lane*	E7 F7 C7 B3 G6 G6 A5 G6 B6 B8 B3 E3 B6 D3 G7	Sandy's Way* Sawyer Drive* Scenic Lane* School House Lane Shaw Hill Road Shelby Drive Sheltie Way Silas Warren Drive Skeet Club Lane* Skyway Drive Skyway Valley Smith Road Smokey Lane* Southgate Drive* Springbrook Drive	A1 D3 E3 D4 G1 B3 F6 B2 C2 B7 B7 F4,F3,G3 E4,E5 G5 E3		
Crab Apple Lane* Creamery Road Crogan Road Cross Lane* Currier Drive* Cyr Drive*  Dave's Way* Deerfield Drive Diesel Shop Road Dorr's Lane* Drury Lane* Duguay Lane* Duran Farm Lane*	F6 F1 A6 D4 D6 D6 G5,G6 C5 F5,F6 G4 C6 D2 C3	Lexington Drive Liberty Drive* Lilac Lane* Lily Lane Littlefield Avenue Logistics Lane* Lords Way*  Mack Lane* Mansell Road Mapleleaf Lane Masson's Lane* McDougal Drive McLeod's Lane* McPherson Lane* Meadow Lane*	E7 F7 C7 B3 G6 G6 A5 G6 B6 B8 B3 E3 B6 D3 G7 E5	Sandy's Way* Sawyer Drive* Scenic Lane* School House Lane Shaw Hill Road Shelby Drive Sheltie Way Silas Warren Drive Skeet Club Lane* Skyway Drive Skyway Valley Smith Road Smokey Lane* Southgate Drive* Springbrook Drive Spruce Street	A1 D3 E3 D4 G1 B3 F6 B2 C2 B7 B7 F4,F3,G3 E4,E5 G5 E3 D2		
Crab Apple Lane* Creamery Road Crogan Road Cross Lane* Currier Drive* Cyr Drive*  Dave's Way* Deerfield Drive Diesel Shop Road Dorr's Lane* Drury Lane* Duguay Lane* Duran Farm Lane*  Eagle Way*	F6 F1 A6 D4 D6 D6 C5 F5,F6 G4 C6 D2 C3	Lexington Drive Liberty Drive* Lilac Lane* Lily Lane Littlefield Avenue Logistics Lane* Lords Way*  Mack Lane* Mansell Road Mapleleaf Lane Masson's Lane* McDougal Drive McLeod's Lane* Meadow Lane* Meadow Lane*	E7 F7 C7 B3 G6 G6 A5 G6 B6 B6 B3 E3 B6 D3 G7 E5 F6	Sandy's Way* Sawyer Drive* Scenic Lane* School House Lane Shaw Hill Road Shelby Drive Sheltie Way Silas Warren Drive Skeet Club Lane* Skyway Drive Skyway Valley Smith Road Smokey Lane* Southgate Drive* Springbrook Drive Spruce Street St. Louise Avenue	A1 D3 E3 D4 G1 B3 F6 B2 C2 B7 B7 F4,F3,G3 E4,E5 G5 E3 D2 A5		
Crab Apple Lane* Creamery Road Crogan Road Cross Lane* Currier Drive* Cyr Drive*  Dave's Way* Deerfield Drive Diesel Shop Road Dorr's Lane* Drury Lane* Duran Farm Lane*  Eagle Way* Edenfield Drive	F6 F1 A6 D4 D6 D6 C5 F5,F6 G4 C6 D2 C3 D6 B1	Lexington Drive Liberty Drive* Lilac Lane* Lily Lane Littlefield Avenue Logistics Lane* Lords Way*  Mack Lane* Mansell Road Mapleleaf Lane Masson's Lane* McDougal Drive McLeod's Lane* Meadow Lane* Meadow Ridge Drive Melody Lane*	E7 F7 C7 B3 G6 G6 A5 G6 B6 B6 B3 E3 B6 D3 G7 E5 F6 E5	Sandy's Way* Sawyer Drive* Scenic Lane* School House Lane Shaw Hill Road Shelby Drive Sheltie Way Silas Warren Drive Skeet Club Lane* Skyway Drive Skyway Valley Smith Road Smokey Lane* Southgate Drive* Springbrook Drive Spruce Street St. Louise Avenue Stage Road	A1 D3 E3 D4 G1 B3 F6 B2 C2 B7 B7 F4,F3,G3 E4,E5 G5 E3 D2 A5 D4		
Crab Apple Lane* Creamery Road Crogan Road Cross Lane* Currier Drive* Cyr Drive*  Dave's Way* Deerfield Drive Diesel Shop Road Dorr's Lane* Drury Lane* Duguay Lane* Duran Farm Lane*  Eagle Way*	F6 F1 A6 D4 D6 D6 C5 F5,F6 G4 C6 D2 C3	Lexington Drive Liberty Drive* Lilac Lane* Lily Lane Littlefield Avenue Logistics Lane* Lords Way*  Mack Lane* Mansell Road Mapleleaf Lane Masson's Lane* McDougal Drive McLeod's Lane* Meadow Lane* Meadow Lane*	E7 F7 C7 B3 G6 G6 A5 G6 B6 B6 B3 E3 B6 D3 G7 E5 F6	Sandy's Way* Sawyer Drive* Scenic Lane* School House Lane Shaw Hill Road Shelby Drive Sheltie Way Silas Warren Drive Skeet Club Lane* Skyway Drive Skyway Valley Smith Road Smokey Lane* Southgate Drive* Springbrook Drive Spruce Street St. Louise Avenue	A1 D3 E3 D4 G1 B3 F6 B2 C2 B7 B7 F4,F3,G3 E4,E5 G5 E3 D2 A5		

Road names with asterisk (\*) are private roads/driveways and they must take their trash to the nearest public road for trash pickup.



**Per Maine State Law**, "A dog may not be kept within the limits of the State, unless the dog has been licensed by its owner or keeper in accordance with the laws of this state."

Dog registrations are <u>annual</u> and can be obtained starting October 15th. A copy of the rabies certificate <u>must</u> be provided when registering your dog.

<u>Registrations:</u> An additional late fee begins on February 1<sup>st</sup>. Dog registrations allow the Town Office and Animal Control to locate the owners in the case of a lost dog being found.

A dog does not need to be registered until he/she is 6 months old.

#### Fees:

- Spayed or Neutered: \$6.00
- Not Spayed or Neutered: \$11.00
- Late fee (added onto the original license fee): \$25.00

#### Dog licensing fees pay for:

- Local Animal Control Officers and State Humane Agents
- Investigation of animal cruelty complaints and enforcement of Animal Welfare Laws
- Compliance with rabies vaccination of dogs
- Care for sick and injured stray animals
- Return of lost dogs to their owners

You may register your dog at the Hermon Town Office between 8a.m. and 4p.m.

If your dog has already been registered in Hermon, you may renew the registration online, by January 31<sup>st</sup>, at the following site:

https://www1.maine.gov/cgi-bin/online/dog\_license/index.pl

#### To register your dog online, you will need:

- Credit Card
- License/Tag number (Renewal only)
- State of Maine Rabies certificate
- Veterinarian's name and phone number
- Spay or Neuter Certificate (If applicable)



#### **Local Veterinarians:**

Bangor Veterinary Hospital	1648 Broadway, Bangor	(207) 947-7103
Brewer Veterinary Clinic	111 Pierce Rd, Brewer	(207) 989-6531
Broadway Veterinary	1391 Broadway, Bangor	(207) 942-2281
Kindred Spirits Veterinary	857 River Rd, Orrington	(207) 825-8989
Penobscot Veterinary Services	411 Davis Rd, Bangor	(207) 947-6783
River Road Veterinary Hospital	210 River Rd, Orrington	(207) 825-2105
Veazie Veterinary Clinic	1522 State St, Veazie	(207) 941-8840

Animal Control Officer: (207) 945-4636



#### **DRIVEWAY SAND & WINTER TIPS**

Residents of Hermon can come to Hermon Public Works to get sand for slippery driveways and walkways for *free!* The pile is at the far end of the town office parking lot and is mixed with road salt.

Please visit the town office parking lot for your driveway sand when road maintenance operations are not taking place. <u>Sand is for private residential use only.</u>

Questions? Call (207) 848-1010 option # 8.

#### Winter Driving Tips in Maine By Sgt. Gary Decker

If you find yourself hitting the roads during adverse weather conditions, consider these driving tips to stay safe during your journey:

- 1. **Inspect your vehicle.** Make sure you have adequate tires on the front and rear of your vehicle with good winter tire tread. Check your tire's air pressure to make sure it is adequate.
- 2. **Make sure your vehicle and windows are clear of snow and ice.** Maintain good visibility of the road and of others. Check your windshield wipers and replace them if needed.
- 3. **Drive slowly.** A good rule of thumb is to reduce speed by 50 percent in snowy and icy conditions. Leave enough distance between you and the vehicle in front of you in case you need to brake unexpectedly. Make sure you plan your trip accordingly and give yourself some extra time to reach your destination safely.
- 4. **Pack a winter travel safety kit.** Include a cell phone, ice scraper and brush, tow rope, blanket, flashlight with good batteries, lock de-icer, matches, and even some snacks and water in case you get stranded along your way.
- 5. **Keep a light touch on the controls.** Smooth operation is the key to keeping control in slippery situations. Nervousness can lead to a hard clench on the steering wheel, which can result in loss of control. Consciously loosen your grasp or stretch out your fingers from time to help prevent that white-knuckled grip.
- 6. **Know how to recover from skids.** When braking on a slippery road, it's all too easy to "lock up" your wheels by stepping on the brakes a little too hard. If you start to skid, steer the vehicle gently in the direction you want the front of your vehicle to go and don't touch your brakes. This used to be called "turning into the skid," but tests have shown that drivers often misinterpret these words in real-life situations.
- 7. **If you get stuck, stay in your vehicle.** Stay warm and wait for assistance. Don't stand outside of your vehicle as another vehicle could lose control and skid in your direction. Stay in your vehicle for protection. Make sure that your exhaust pipe is clear of any obstructions, including snow and ice; if you don't, carbon monoxide gas can build up inside the vehicle.
- 8. Most of all DRIVE SAFE!!



#### **ELECTRONIC & HAZARDOUS WASTE DISPOSAL**

# What is Household Hazardous Waste? How do I know if the item I wish to dispose of is hazardous?

Household hazardous waste <u>cannot</u> be included in your regular trash that is collected curbside. Hazardous waste contains chemicals that pose significant environmental hazards if not properly disposed of. Common examples of household hazardous waste are as follows:

Latex & Oil Paint	TVs	Pesticides &	Florescent Lights
		Insecticides	
Thermometers &	Oil & Gasoline	Computer Monitors	Cleaning Products &
Thermostats		_	Chemicals

If you have a question about whether the material you wish to dispose of is hazardous and if it should/should not be included in your regular trash collection, please contact the town office at (207) 848-1010.

#### How do I properly dispose of Household Hazardous Waste?

#### **Latex Paints**

Allow the paint to evaporate by taking the lid off. Cat litter can be added to the can to fasten drying time. Once the paint is dried out, place the can with contents into 2 trash bags. Place in normal trash for pickup.

#### Oil-Based Paints, Varnishes & Polyurethanes

Oil based paints, varnishes & polyurethanes are considered hazardous waste and must be properly disposed of. The best way to dispose of paint is to use it! If you cannot use it, try giving it away or donating it to an organization that can.

Dispose of waste paint through the Maine Paint Care program: http://www.paintcare.org/drop-off-locations



#### Car, Lawn Mower, and Boat Batteries

Residents should consider returning these to the place they were purchased or call AIM at (207) 947-3710 to inquire about disposal.

#### Pesticides / Insecticides

Once a year, usually in the fall, the Maine Pesticide Board provides a free collection of obsolete pesticides. To participate, you must send in a registration form that will include information of what you plan to bring to the collection.

To learn more, please visit: http://www.thinkfirstspraylast.org

If you cannot participate in the annual obsolete pesticide collection, please call the Maine Board of Pesticides Control at (207) 287-2731.

#### For All Other Household Hazardous Waste

You can contact the Bangor office of the Maine Department of Environmental Protection at (207) 941-4570 to find out about additional ways to dispose of hazardous waste.

The Maine Environmental Depot, located in Lewiston, accepts household hazardous waste from any Maine citizen. To learn more about the depot, please call: (207) 786-7390.

In addition, residents can also call the following local waste management facilities to inquire about hazardous waste disposal:

• Pine Tree Waste: (207) 862-4200 Ext. 220

• Wesco Distribution: (207) 942-6713

• Casella Waste Systems (207) 593-3185



#### **GENERAL ASSISTANCE**

#### General Assistance Overview

The General Assistance Program is intended to assist people who are in need and have nowhere else to turn. It provides assistance for basic necessities such as rent, food, personal and household supplies, medication, heating fuel, utilities and other essential services. All assistance granted is in voucher form. No cash assistance is granted.

#### How to Apply

Applications for General Assistance are available at the Town Office upon request.

#### When Assistance is Granted

The administrator must issue a written decision within 24 hours of receiving a completed application. If you have not provided all the information needed to determine your eligibility you may be deemed ineligible until the information is provided.

#### **Eligibility**

With the exception of "first time" applicants, anyone applying for General Assistance must document their use of income. Current receipts showing how income has been spent are required. Only receipts for basic necessities are considered allowed expenses, which include but are not limited to food, rent, heating fuel, utilities, medication and work related expenses. **Spend your money only on basic necessities and keep your receipts.** 

#### Confidentiality

The information concerning your request for assistance, including the application, budget sheet, decision and other information regarding your case is strictly confidential. You, your attorney, the administrator and certain government personnel may review your records, but the general public may not review your records unless you have given your express permission.



#### **Fraud**

If the administrator finds out that you have not told the truth, you will be disqualified from receiving GA for 120 days. In addition, the administrator may refer your case over to the Police Department or District Attorney's Office for committing General Assistance fraud, which is a Class E crime. The administrator does not want to disqualify you or get you in trouble with the law, so make sure to always tell the truth when you apply for General Assistance.

#### **Hermon GA Contact Information**

Town Manager: Stephen Fields

Telephone Number: (207) 848-1010

Town of Hermon GA Office Hours: Wednesday, 8:00am-12:00pm





The Hermon Connection is a bi-monthly publication the Town distributes to residents to inform them on what has been happening throughout the Hermon community. Articles are submitted from the town employees and the general public. Recent publications of *The Hermon Connection* can also be found on hermonmaine.gov.

Hermonmaine.gov → 'Life' → 'The Hermon Connection'

If you have an article you'd like to submit or you are a business in Hermon and would like to advertise in *The Hermon Connection*, please contact Lindsey Ouellette at: ouellettel@hermonmaine.gov. Submissions must be print ready. The prices for advertisements are:

- \$25.00 for 1/8 page per edition
- \$50.00 for 1/4 page per edition

<u>Deadlines for submission are approximately the 20<sup>th</sup> of February, April, June, August, October, and December.</u>

If you do not have a Hermon mailbox, or if you would like to obtain a duplicate copy of *The Hermon Connection*, please email Lindsey at:

#### ouellettel@hermonmaine.gov

Please include your name and address in the email, with a subject line "Connection"



#### **INLAND FISHERIES & WILDLIFE**

The Hermon Town Office is an Inland Fisheries & Wildlife agent and is capable of issuing you the following:

Registration	Recreation	
• ATV	Hunting License	
• Boat	Fishing License	
<ul> <li>Snowmobile</li> </ul>		
*Prices vary. Please contact the Hermon Town Office for specific pricing at 848-1010*		

You may also purchase your registrations or licenses online by going to the following link:

http://www.maine.gov/online/sporting/

Laws and regulations books can be obtained online at the following link:

https://www.maine.gov/ifw/

The Hermon Town Office is open Monday-Friday from 8am-4pm



#### **MOTOR VEHICLE**

The Hermon Town Office is an agent of the Bureau of Motor Vehicles. All new registrations and registration renewals can be completed at the Town Office. Excise Tax, plate fees, and agent fees are associated with registering your vehicle and are <u>annual</u> fees. All registrations require you to bring in <u>current mileage</u> and your vehicles <u>current insurance card</u>.

#### **Hermon Town Office registration hours:**

New registrations: 8:00a.m. – 3:45p.m

Registration Renewals: 8:00a.m. – 4:00p.m.

#### \*The Hermon Town Office does not give quotes over the phone\*

#### What to bring in:

New Registration	New Registration	Registration
Dealer	Private Sale	Renewal
Current Maine Insurance	Current Maine Insurance	Current Maine Insurance
Current Mileage	Current Mileage	Current Mileage
Monroney/Window     Grid (Grid	Bill/Gift of Sale	Previous Registration
Sticker (If it's not a used vehicle)	• Title (Back filled out and signed off by <u>all</u> seller(s).	
Title Application	• Lien-holder information	
Bill of Sale - Proof you paid sales tax or lease agreement	(If applicable)  *If you would like to transfer your plates off another	
• Lien-holder information (If applicable)	vehicle, please bring in the old registration*	
*If you would like to transfer your plates off another vehicle, please bring in the old registration*		



If you have any registration or license restrictions, such as an SR-22, you must first pay your excise tax at the Town Office and then complete your registration at a full-service Motor Vehicle Branch.

Vanity plates must be ordered at the DMV or online at the following site:

https://www1.maine.gov/online/bmv/vanity/

Department of Motor Vehicle	Bureau of Motor Vehicle
396 Griffin Rd Suite 202	101 Hospital St, Augusta
(207) 942-1319	(207) 624-9000

The Hermon Town Office accepts cash, checks, and credit/debit cards as payment. The use of a debit or credit card adds an additional 2.5% of the transaction for the bank transfer fee.

#### Rapid Renewal:

If you have registered your vehicle in Hermon, and your vehicle is registered for <u>under 12,000lbs</u>, you are able to process any further registration renewals, for that vehicle, online at the following site:

https://www1.maine.gov/online/bmv/rapid-renewal/

<sup>\*</sup>Vehicles 1995 and newer require a title. Vehicles 1994 and older no longer require a title\*



#### **EXCISE TAX**

#### What is excise tax?

Excise tax is an annual tax that must be paid prior to registering your vehicle. Except for a few statutory exemptions, all vehicles registered in the State of Maine are subject to excise tax.

Excise tax is defined by State Statute as a tax levied annually for the privilege of operating a motor vehicle or camper trailer on the public ways.

#### Where do I pay excise tax?

Excise tax is paid at the local town office where the owner of the vehicle resides. When your vehicle needs to be registered, excise tax is collected prior to the registration.

#### How much is excise tax?

The amount of tax you pay depends on two things:

1. The age of the vehicle 2. MSRP (manufacturers suggested retail price)

Excise tax is calculated by multiplying the MSRP by the mil rate as shown below. The rates drop back on January 1<sup>st</sup> of each year.

First Year	.0240 mil rate
Second Year	.0175 mil rate
Third Year	.0135 mil rate
Fourth Year	.0100 mil rate
Fifth Year	.0065 mil rate
Sixth Year	.0040 mil rate

For example, a 3 year old car with an MSRP of \$19,500 would pay \$263.25 in excise tax.

 $($19,500 \times .0135 = $263.25)$ 



#### Where does the tax go?

The town that collects the excise tax can use it as revenue towards the annual town budget. Typically, the revenue is spent on local road maintenance, construction, and repairs.

#### Why is the tax based on the MSRP?

Excise tax was designed with equity in mind. In 1925, this tax was enacted as a Maine Law. At the time, the Legislature decided that the fairest tax assessment would be based on what the manufacturer suggest it sell for. This law has remained in effect for over 75 years to ensure that everyone who drives the same vehicle is paying the same amount of tax.

The Maine State Statues regarding excise tax can be found in Title 36, Section 1482.

http://www.mainelegislature.org/legis/statutes/36/title36sec1482.html



#### **PLATES**

Plate options provided by the Town of Hermon are among the following:

Agriculture	Antique Auto	Animal Welfare	Barbara Bush Children's Hospital	Black Bear
Breast Cancer Support	Combination	Conservation	Commercial	Commercial Tractor
Farm	Lighthouse	Lobster	Motorcycle/Moped	Motor Home
Pine Tree or No Tree Passenger (Standard)	Support Troops	Sportsman	Trailer	University of Maine System
Veteran	Custom Vehicle	Special Equipment		

<sup>\*</sup>License plate fees vary. Please visit the Hermon Town Office to inquire about license plate fees.

#### **AGENT FEE**

Agent fee for new registrations: \$6.00

Agent fee for registration renewals: \$5.00



# **POLICE**

#### PHONE NUMBERS & HELPFUL LINKS

Dial 911 in an emergency!
Non-Emergency Dispatch/ Animal Control/ Penobscot Regional Communications Center:
(207) 945-4636
Records Division/Sex Offender Registry Fingerprints & Enrollment:
(207) 947-4585
Partners for Peace Hotline:
1-800-863-9909
Helpful Links:
Pay Your Ticket:
https://www.informe.org/cgi-bin/paytixx/paytixx.pl
Purchase a Crash Report:
https://buycrash.lexisnexisrisk.com/
Request Criminal History Records and Juvenile Crime Information:
https://www5.informe.org/online/pcr/
Search the Sex Offender Registry:

http://sor.informe.org/cgi-bin/sor/index.pl



#### **REAL ESTATE TAXES**

Bill Date	Tax Bills go out in the mail between the end of September and November. Bills cannot be generated until commitment has occurred, which varies from year to year.
Bill Period	Tax Bills cover the fiscal year, July 1st of the previous year through June 30th of the current year.
Due Date	Hermon only has one tax due date per year. <u>Taxes are currently due on April 1st</u> . Payments may be made <u>any</u> time. Prepayments are accepted and encouraged.
Interest Date	Interest will begin accruing on the first business day after the due date at a rate set by the State of Maine.
Lien Date	The lien process starts 8 to 12 months after the commitment date.
<u>Foreclosure</u>	Foreclosure will take place 18 months after the lien date.

Payments can be made in person or online at the following link:

https://epayment.informe.org/payportonline/disclaimer/1861

To acquire tax information, feel free to call the Hermon Town Office at 848-1010.



#### **Mission Statement**

"To provide the residents of Hermon with recreational opportunities that enrich their social, physical and intellectual experience while they interact as a connected community. Hermon Recreation's combined goals will be to provide gatherings which foster fitness and wellness in an atmosphere that is positive, safe, and accessible for all Hermon residents to enjoy."

Location	<b>Contact Information</b>
	Mailing Address:
	333 Billings Rd. Hermon, ME 04401
Recreation Office:	<b>Recreation Director</b>
located in the Hermon Middle School	Before & After School/Summer Director
rocated in the Hermon Madre School	Lindsey Ouellette
K-4 Before & After School Program:	Phone: (207) 848-8014
located in the Hermon Elementary School	Email: ouellettel@hermonmaine.gov
location in the frontier Elementary Series	Recreation Programmer
	Isaiah Marseille
	Phone: (207) 848-4075
	Email: marseillei@hermonmaine.gov

To inquire about current or upcoming programs, to register for programs, or to make a payment, please visit Hermon Recreation's website at the following link:

#### http://www.hermonrec.com/info/default.aspx

At the link above, you will also find a map of the trails around Hermon's School Departments.

You may also find Hermon Recreation's information on hermonmaine.gov.

Hermonmaine.gov → 'Departments' → 'Parks & Recreation Department'

Payments can also be made in person at the Hermon Town Office Monday-Friday, 8a.m. – 4p.m.



#### **SCHOOL DEPARTMENT**

Patricia A. Duran School: 235 Billings Road

Hermon Middle School: 29 Billings Road

Hermon High School: 2415 Route 2

Superintendent's Office: 31 Billings Road, in front of Hermon Middle School

To contact the Hermon School Department, please call (207) 848-4000, and select one of the following options:

1. Hermon High School: ext. 1300 / 1301 or (207) 848-4027

2. Hermon Middle School: ext. 2018 or (207) 848-4070

3. Patricia A. Duran School: ext. 3015 / 3016 or (207) 848-4081

4. Superintendent's Office, Special Services, and Information Services (or ext. 6100)

Notify the School of a Students Absence: Please call the school directly

Sports Line: (207) 848-4602

Transportation Maintenance Supervisor: ext. 2409 or (207) 848-4089

#### School Cancellation Notice

Radio Stations and Television Channels that will announce school cancellations:

WABI TV5	WBZN	WDEA-AM	WEZQ
WABI I V3	(107.3)	(1370)	(92.9)
WLBZ	WQCB	WVII	WWMJ
(Channel 2)	(Q 106.5)	(Channel 7)	(95.7)



#### **SCHOOL COMMITTEE**

<u>Member</u>	Term Expiration
Stephanie Oiler	June 30, 2027
Anthony Reynolds – Chair	June 30, 2027
Jon Smith	June 30, 2028
Gene Sullivan Jr. – Vice Chair	June 30, 2028
Brian Veneziano	June 30, 2027

2025-2026 Hermon School Committee Meetings		
July 7, 2025	January 12, 2026	
August 4, 2025	February 9, 2026	
September 8, 2025	March 9, 2026	
October 6, 2025	April 13, 2026	
November 10, 2025	May 11, 2026	
December 8, 2025	June 8, 2026	
	June 13, 2026	
Meetings are normally held at Hermon High School, in the auditorium or library at 6:30p.m.		

School Committee Agenda and Minutes can be found at:

https://www.hsd.hermon.net/page/school-committee

Dates and times subject to change.



#### **STAFF DIRECTORY**

	TITLE	EMAIL	PHONE
Town Manager			
Stephen Fields	Town Manager	sfields@hermonmaine.gov	848-1015
Town Council			
Joshua Berry	Town Councilor	joshua.berry@hermonmaine.gov	
Adam Brewer	Town Councilor	adam.brewer@hermonmaine.gov	
Richard Cyr	Town Councilor	richard.cyr@hermonmaine.gov	735-3746
Jason Forbes	Town Councilor	jason.forbes@hermonmaine.gov	
Terry Hamm-Morris	Town Councilor	terry.hamm-morris@hermonmaine.gov	
Christopher Gray	Town Councilor	christopher.gray@hermonmaine.gov	356-2083
Ronald Murphy	Town Councilor	ronald.murphy@hermonmaine.gov	848-5462
Clerk's Office			
Kristen Cushman	Town Clerk + Tax Collector	cushmank@hermonmaine.gov	848-1012
Brooke Deschaine	Deputy Clerk	Deschaineb@hermonmaine.gov	848-1010
Angela Ireland	Deputy Clerk	irelanda@hermonmaine.gov	848-1010
Keely Gonyea	Deputy Clerk	gonyeak@hermonmaine.gov	848-1010
Finance			
Rylee Cushman	Finance Director	cushmanr@hermonmaine.gov	848-1043
Rebecca Wilber	Finance Assistant	wilberr@hermonmaine.gov	848-1045
<b>Code Enforcement</b>			
Jessefa Murphy	Code Enforcement Officer	murphyj@hermonmaine.com	848-1042
Assessing			
Katherine Waite	Assessor	waitek@hermonmaine.gov	848-1049
Gabriel Brady	Appraisal Technician	bradyg@hermonmaine.gov	848-1049
Fire Department			
Cody Sullivan	Fire Chief	sullivanc@hermonmaine.gov	848-1046
Mike Simmons	Deputy Chief	simmonsm@hermonmaine.gov	848-5986
Chandler Corriveau	Captain	corriveauc@hermonmaine.gov	848-5986
Byron Ouellette	Captain		
Bob DiBona	Sergeant		848-5986
Josh Mcpherson	Lieutenant		848-5986
Aaron Jellison	Fire Fighter & Medic		
Steve Anderson	Fire Fighter & EMT		
Vicki Gonyea	Secetary, Fire Fighter & EMT	gonyeav@hermonmaine.gov	848-5986
		31	
Police			

Gary Decker	Sergeant	gary.decker@hermonmaine.gov	848-1014
Penobscot Sheriff's Dept	Non-Emergency Dispatch:		945-4636
	Emergency:		911

<b>Economic Developme</b>	nt		
Scott Perkins	Economic Development Director	sperkins@hermonmaine.gov	852-2403
Recreation			
Lindsey Ouellette	Parks&Recreation Director	ouellettel@hermonmaine.gov	848-8014
Julie Nadeau	Before&After School/Summer Director	nadeauj@hermonmaine.gov	848-8014
			848-4000
Isaiah Marseille	Recreation Programer	marseillei@hermonmaine.gov	ext 2003



#### **TOWN COUNCIL**

**Per the Hermon Town Charter**, "Councilpersons shall be at least 21 years of age, shall be registered voters of the Town and shall reside in the Town during their term of office. After serving three full consecutive terms as a Councilperson, an individual must wait one year before serving on the Council again."

Councilor	Term Ends
Joshua Berry	June 30, 2027
Adam Berry	June 30, 2028
Richard Cyr	June 30, 2028
Jason Forbes	June 30, 2028
Christopher Gray	June 30, 2026
Terry Hamm-Morris	June 30, 2027
Ronald Murphy	June 30, 2026

Council Meetings can be viewed through the live zoom broadcast on https://www.hermonmaine.gov/town-government/town-council/. Agenda, Packets, and Minutes can also be found on https://www.hermonmaine.gov/town-government/town-council/

2025-2026			
Council Meeting Schedule: Pub	Council Meeting Schedule: Public Safety Meeting Room 6p.m.		
July 16, 2025	March 25, 2026		
July 23, 2025	April 8, 2026		
August 6, 2025	May 6, 2026		
September 10, 2025	June 11, 2026		
October 8, 2025	June 24, 2026		
November 5, 2025	July 22, 2026		
December 10, 2025			
January 14, 2026			
February 11, 2026			
March 11, 2026			
Meeting dates and times are subject to change			



#### Transfer Station General Information Located at 200 New Boston Road Hermon, Maine 04401

This information and fee schedule is effective April 26, 2025, through November 22, 2025.

#### **Operational Day/Time**

The Transfer Station is open to residential residents of the Town of Hermon only, no commercial/contractor use allowed. Annual permit is required to access the facility.

<u>Saturday – 08:00am to 04:00pm</u>

Open for season: April 26, 2025

*Site will be closed in observance of holidays:* 

Memorial Day – Saturday, May 24, 2025 Independence Day – Saturday, July 5, 2025 Labor Day – Saturday, August 30, 2025

Close for season (last day of use): November 22, 2025

#### **CASH ONLY**

#### **Information**

Attendant will only accept cash. No check, money order or credit cards accepted at this time.

#### Please take notice

Bagged household waste must be put out curbside for weekly trash collection.

Disposing of Other Recycled Material. Residents can drop off clean recycling and cardboard at the back of the Town Office parking lot in the containers 24/7.

This area is under 24-hour video surveillance.

#### Transfer Station General Information Permit and Fee Schedule

Annual Permit, proof of residency required.	\$10.00
Bulky Items (example: furniture, mattress)	\$20.00 per item
Propane Tanks – portable, only accepted if empty with valve removed	\$10.00 per item
Scrap Metal – *No charge for small single items (arm full)	\$30.00 per load
White Goods (with or without freon)	\$20.00 per item
Computer/CPU, Laptop, Hard drives, Printers/Fax/Scanner Television/CRT Monitors	\$ 5.00 each
Smoke detectors	\$10.00 each
Specialty Recycling Car Batteries Cell Phones Light Bulbs to include: Halogen/Incandescent bulbs/U-Bend/Circle/ CFL Bulbs/ HID/Sodium Lamps/Florescent Lamp or bulb/ UV Lamps/4ft Coated Fluorescents	\$10.00 each \$ 5.00 each \$ 2.00 each
Grass clippings and clean leaf waster - compost area	No Charge
Demolition Debris – No shingles, roofing material allowed.	
Passenger Vehicle/SUV (if material inside) No trailer attached	\$10.00
Pick-up Truck - 6ft bed (short)	\$25.00
Pick-up Truck – 8ft bed (long)	\$50.00
Utility Trailer smaller than 6x10	\$25.00
Utility Trailer 6x10 or larger	\$50.00
Pick-up with sideboards	\$75.00
Single Axle Dump trailer	\$50.00
Dual Axle Dump trailer	\$75.00
Pick-up Truck with dump body	\$75.00

#### Example:

Passenger/SUV no material inside and hauling utility trailer 6x10. \$0.00 + \$50.00 = \$50.00Pick-up 6ft bed is full of debris and hauling utility trailer. \$25.00 + \$50.00 = \$75.00

#### Frequently Asked Questions (FAQ)

#### Q: How do I prove that I am a Hermon resident?

A: Residents wishing to use the transfer station must purchase a vehicle window sticker at the Town Office or the transfer station with a <u>valid vehicle registration</u>. The sticker is to be placed on the inside windshield of the vehicle transporting the waste. The cost per sticker is \$10.00 (*No commercial/contractor use will be accepted*).

**Note:** The Hermon Transfer Station accepts only residential materials generated in Hermon.

#### Q: What materials will not be accepted at the Hermon Transfer Station?

A: Examples of unacceptable waste include: hazardous waste, paint, tires, auto parts, shingles, chemicals, any liquid waste, waste oil, medical-related waste, pathological waste, dead animals, abandoned or junk vehicles, tree stumps, telephone poles, railroad ties, metal panels greater than 8 feet long, friable asbestos materials, pesticides, sealed drums, pressurized gas cylinders & tanks (full or partially full), hot ashes, odiferous waste, and wastewater sludge.

#### Q: Where can I take a large amount of construction debris?

A: Construction and demolition debris can be taken to the Pine Tree landfill located off the Emerson Mill Road in Hampden. Please call Pine Tree at 207-862-4200 if you have any questions regarding dates, times, or fee schedules.

#### Q: Does the Town of Hermon recycle?

A: Zero sort and cardboard recycling is available at the Town Office parking lot. Cardboard boxes must be broken down before disposal.

#### Q: Does the Town of Hermon have specialty recycling at the Transfer Station?

A: Yes, specialty recycling includes, but is not limited to electronics waste, televisions, monitors, and fluorescent lamps.

#### Q: Does the transfer station take grass clippings and leaves?

A: Yes, the transfer station now accepts <u>clean</u> leaves and grass only at our compost area – free of charge. Contaminated grass and leaf waste will not be accepted at the compost area.

#### Q: How do I dispose of brush and tree limbs?

A: We do not accept. We are unaware of a company accepting brush or tree limbs.



#### **VITAL RECORDS**

Here you will find the information you need regarding vital records (Death Records, Birth Records, and Marriage Records.) Per State law, those requesting vital records must have a direct and legitimate interest in the matter recorded. Additionally, records will only be given to requestor if they fall into one of the following categories:

	Requirements	Birth	Marriage	Death	Non-Certified Copy
Self		Yes	Yes	Yes	Yes
Spouse	Must show marriage license	Yes	Yes	Yes	Yes
Registered Domestic Partner	Must show DP certificate	Yes	Yes	Yes	Yes
Parent(s)	Must be listed on record	Yes	Yes	Yes	Yes
Guardian	Must show court-issued guardianship papers	Yes	Yes	Yes	Yes
Descendant	Must show lineage	Yes	Yes	Yes	Yes
Attorney/ Agent	Must show notarized statement or proof of contract	Yes	Yes	Yes	Yes
Family	Must show proof of relationship	Yes	Yes	Yes	Yes
Genealogists	Without direct & legitimate interest, must show Maine ODRVS researcher card and personal ID	No	No	No	Yes
Genealogists/ Agent	Must show personal ID, Maine ODRVS researcher card, have direct and legitimate interest as agent & written authorization	Yes	Yes	Yes	Yes
Officiant/ Informant/ Establishment	Must be listed on the record, show ID	Yes	Yes	Yes	Yes



Persons requesting vital records must show proof of identification.

The applicant must show **ONE** of the following:

- Driver's License
- Passport
- Government issued picture I.D.

#### Or **TWO** of the following:

- Utility bills
- Bank statements
- Vehicle registration
- Income tax return
- Personal check with address
- A previously issued vital record
- Letter from government agency requesting record (DHHS, WIC)
- Department of Corrections I.D. card
- Social Security Card
- DD 214
- Hospital; birth worksheet
- License/rental agreement
- Pay stub
- W-2
- Voter Registration card
- Disability award from SSA

If you are establishing eligibility to acquire a vital record, one of the following must occur:

- Related applicants must provide proof of lineage
- Domestic partners must provide proof of registration of domestic partnership
- Attorneys must provide a signed, notarized release from family
- Genealogists must provide a State-issued card.

#### How much will a vital record cost?

First copy: \$15.00

Additional copies done on the <u>same day</u> as the first copy: \$6.00 each

Marriage Intentions (VS2-A) can be accessed through this link: https://www.maine.gov/dhhs/mecdc/public-health-systems/data-research/vital-records/forms/index.shtml



#### **VOTER REGISTRATION**

Registering to vote is simple, and you don't have to wait until Election Day! As long as you are a citizen of the United States of America, and at least 18 years of age <u>on or before</u> Election Day, you can register to vote.

Complete your voter registration at the Hermon Town Office:

Monday-Friday between 8:00a.m. - 4:00p.m.

#### What party affiliation options do I have?

- Democratic
- Green Independent
- Republican
- Other qualifying party
- Un-enrolled (no party choice)
- Libertarian
- No Labels

# When should I update my voter registration?

- Marriage/Change of Name
- Change of Address
- Change of Party Enrollment

# What will I need to bring in to register to vote?

- Form of proof for ID:
  - o Maine Driver's License
  - o Maine State ID
- Form of proof for residency:
  - o Current Utility Bill
  - Bank Statement
  - Current Vehicle Registration
  - Pay Stub
  - Government document that shows your name and address

\*If you move from Hermon, please remember to register in the new town of residence. Voter registrations are <u>not</u> automatically transferred!



7/10/2025

# Recycling (behind the Town Office)

### CORRUGATED CARDBOARD ONLY

Boxes with a wavy center layer





#### Cardboard must be broken down and placed in the containers

Please <u>do not</u> place anything other than corrugated cardboard inside of the container.

#### Regular cardboard VS Corrugated cardboard

Regular cardboard is made with thick paper or heavy paper.

Corrugated cardboard is made of a few layers of material, rather then just one sheet.

The recycling area is under camera surveillance- please do the right thing and recycling cardboard only.

Any other material is consider trash and needs to be disposed of in your solid waste that is collected weekly curbside.

**Empty:** Staples, Tape, and labels are OK

**<u>NO</u>**: Oil, paint or chemical stained, wet unclean, or wax-coated cardboard. **<u>NO</u>** strapping or string. **<u>NO</u>** plastic, filmy, or foam packing materials.





7/10/2025

# Zero Sort Recycling Transfer Station 200 New Boston Road

**Hours:** Saturdays: 8:00 am – 4:00 pm (until dusk)

**Closed:** Saturday before Thanksgiving until further notice.

**Holidays:** Closed the following holiday weekends:

Memorial Day Labor Day

# See next page for acceptable items

# RECYCLE HERE

YES



rigid plastic containers #1 - 7



paper, newspaper, paper bags, magazines, envelopes, flyers and books



glass jars and bottles



paper coffee cups and milk, juice, dairy-free milk and broth cartons



cardboard, paperboard and tubes

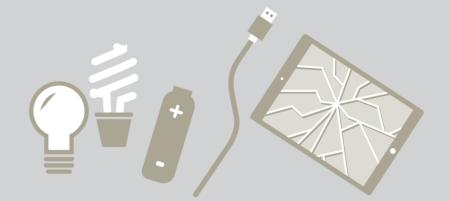


metal cans, pots and pans

NO




plastic bags, bubble wrap or plastic wrap




light bulbs, batteries or electronics



food and yard waste or demolition debris



bagged recyclables or trash



to-go lids, styrofoam, straws and napkins



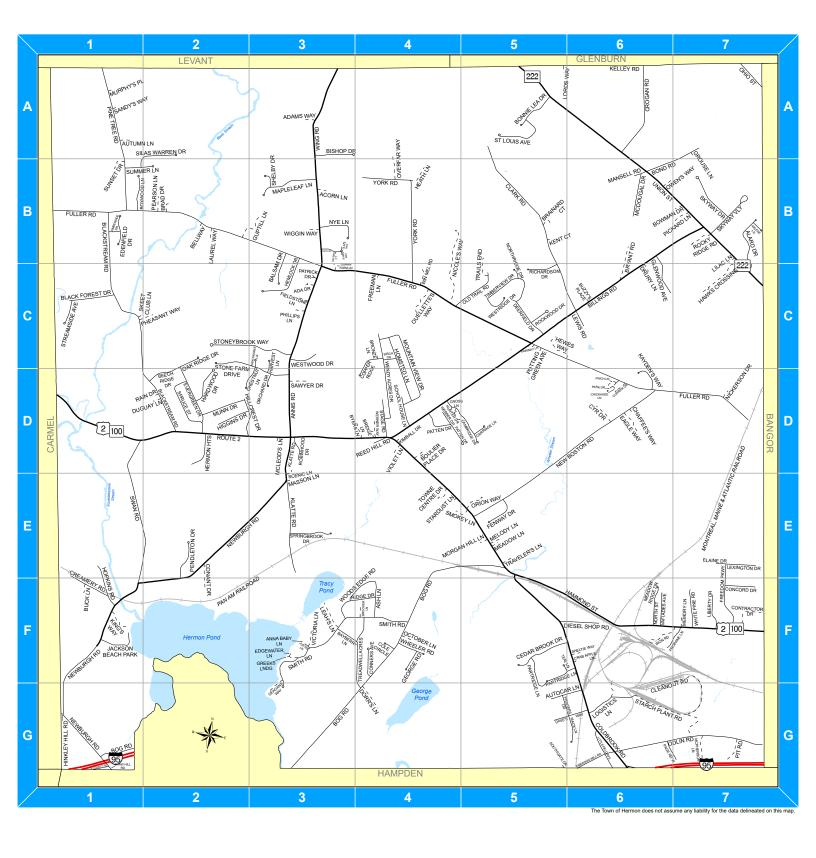
hoses, ropes and textiles




diapers or pet waste



sharps, knives or propane tanks



(SEE BACK FOR INDEX.)







_	I	Edentiald Daine	D1	Maladulana*	T ==	C4   2;22   A2	٨٢
Α		Edenfield Drive	B1	Melody Lane*	E5	St. Louise Avenue	A5
Acorn Lane*	B3	Edgewater Lane	F3	Memory Lane	F7	Stage Road	D4
Ada Drive*	C3	Elaine Drive	E7	Morgan Hill Lane*	E5	Starchplant Road	G6-G7
Adam's Way*	A3	Emerson Mill Road	G6	Mountain View Drive	C4-D4	Stardust Lane*	E4
Alard Drive	B7-C7	Evergreen Drive	D2	Munn Drive	D2	Stoneybrook Way	C2-C3
Amberside Drive	B1	F		Murphy's Place*	A1	Stone Farm Drive	D3
Anna Baby Lane*	F3	Fairway Lane*	C5	N		Streamside Avenue	C1
Annis Road	C3-D3	Fenway Drive	E5	New Boston Road	D6-E5	Summer Lane	B1-B2
Arlene Lane	B7	Fieldstone Lane*	C3	Newburgh Road	E3-G1	Sunset Drive*	B1
Ash Lane	F4	Finch Lane*	D6	Nickerson Drive*	D7	Swan Road	D1-F1
Autocar Lane*	G5-G6	Freedom Parkway	E7-F7	Nicole's Way	B4-C4	T	
Autumn Lane*	A1	Freeman Lane*	C4	North County Road	G1	Teal Lane*	F5
В	AI	Fuller Road	B1-D7	North Street	F6	Timberview Drive	C5
	D2 C2		B1-D/				
Balsam Drive	B3-C3	G		Northridge Drive	C5	Towne Centre Drive*	E4
Bayberry Lane	F3	Geagans Way*	G3	Nye Lane	B3	Trail's End*	C5
Beech Ridge Drive	D2	George Road	F4	0		Traveler's Lane*	E5
Bellway*	B2	Glenwood Avenue	B6-C6	Oak Ridge Drive	C2-D2	Treadwell Acres	F4-G4
Billings Road	B7-D4	Greeks Landing*	F3	October Lane*	F4	U	
Birch Drive	C4	Grouse Lane*	A7	Odlin Road	G6-G7	Union Street	A5-C7
Bishop Drive	A3	Guptill Lane*	B2-B3	Ohio Street	A7	v	
Black Forest Drive	C1	н		Old Trail Road	C4-C5	Vafiades Avenue	F6
Blackstream Road	B1-D2	Hammond Street	E5-F7	Olin's Way	B3	Victoria Lane*	F3
Bog Road	E5-G1	Hardwood Drive	D2	Orchard Drive	D3	Violet Lane	D4
Bog Road Bond Road	A7-B6	Harvest Lane	C3-D3		E5	W	D4
				Orion Way*			D4
Bonnie Lea Drive	A5	Hawks Crossing	C7	Ouellette's Way*	C4	Webber Drive	D4
Boulier Place Drive	D4	Hawthorne Lane	C3-D3	Overfar Way*	B4	Wendy Acres Drive	C4-D4
Bowman Drive*	B7	Heath Lane*	B4	Owen's Way*	B6	Werner Way*	D4
Boxwood Lane	B1	Hemlock Drive	B3-C3	P		Westridge Drive	C5
Brad Drive*	B2	Hermon Heights	D2	Page Road West*	G6	Westwood Drive	C3
Brainard Court*	B5	Hewes Way*	C5	Park Drive*	D6	Wheeler Road	F4
Bridge Lane*	D4	Higgins Drive	D2	Partridge Lane*	F5-F6	White Pine Road*	F7
Bronze Lane*	C4	Hillcrest Drive	D2	Patrick Drive*	C3	Wiggin Way*	B3
Brooker Lane*	F4	Hinkley Hill Road	G1	Patten Drive	D4	Win Mel Road*	C4
		•			B2		-
Bryant Road	B6-C6	Homsted Lane	C4-D4	Pearson Lane*		Wing Road	A3-C3
Buck Lane*	F1	Hopkins Road	E1-F1	Pendleton Drive	E2-F2	Woods Edge Road	F3-F4
Buzzy's Place*	C6	Hunter Drive*	D4	Pheasant Way*	C1-C2	Υ	
Byers Lane*	D4	ı		Phillips Lane*	C3	York Road	B4-C4
С		Interstate 95	G1-G7	Pickard Lane*	B7		
Caleb's Court*	В3	Iron Road*	F6	Pine Tree Road	A1-B1		
Cambridge Drive	D4-D5	J		Pit Road*	G7		
Carriage Lane*	D5	Jackson Beach Park*	F1	Printer's Drive*	G5-G6		
Cedar Brook Drive	F5	Justin Lane*	F3	Propane Lane*	F6-F7		
Chaffee's Way*	D6	K		Putting Green Avenue*	C5		
Chestnut Lane	D2-D3	Kayden's Way	D6	R			
Chickadee Lane*	D6	Kelley Road	A5-A7	Rain Drive*	D2		
		•			D4		
Clark Road	A5-C6	Kent Court*	B5	Reed Hill Road			
Cleanout Road	G6-G7	Kimball Drive*	D4	Richardson Drive	C5		
Coldbrook Road	F5-G6	King's Way*	F1	Ridge Drive	F3-F4		
Cole Circle	F4	Klatte Road	D3-E3	Robinhood Drive	D3		
Conant Drive*	E2-F2	L		Rockwood Drive	C5		
Concord Drive	F7	Laurel Way*	B2	Rocky Ridge Road	B7		
Conners Avenue	F4	Leah's Lane*	F3	Route 2	D1-F7		
Contractor Drive*	F7	Lewis Road	C6	S			
Copper Ridge	C4-D4	Lexington Drive	E7	Sam's Way*	В3		
Crab Apple Lane*	F6	Liberty Drive*	F7	Sandy's Way*	A1		
Creamery Road	F1	Lilac Lane*	B7-C7	Sawyer Drive*	D3		
•	A6		B7-C7	Scenic Lane*	E3		+
Crogan Road		Lily Lane					<del> </del>
Cross Lane*	D4	Littlefield Avenue	G6	School House Lane	D4		
Currier Drive*	D6	Logistics Lane*	G6	Shaw Hill Road	G1		
Cyr Drive*	D6	Lords Way*	A5	Shelby Drive	B3		ļ
D		M		Sheltie Way*	F6		
Dave's Way*	G5-G6	Mack Lane*	G6	Silas Warren Drive	B1-A2		<u> </u>
Deerfield Drive	C5	Mansell Road	B6	Skeet Club Lane*	C1		
Diesel Shop Road	F5-F6	Mapleleaf Lane	В3	Skyway Drive	B7		
Dorr's Lane*	G4	Masson Lane*	E3	Skyway Valley	B7		
Drury Lane*	C6	McDougal Drive	B6	Smith Road	F4-G3		
Duguay Lane*	D2	McLeod's Lane*	D3	Smokey Lane*	E4-E5		
<u> </u>					ł		-
Duran Farm Lane*	C3	McPherson Lane*	G7	Southgate Drive*	G5		
E		Meadow Lane*	E5	Springbrook Drive	E3		
Eagle Way*	D6	Meadow Ridge Drive	F6	Spruce Street	D2		
Lugic Way							